

## FY 2023/2024 County Transportation Plan

Conecuh County

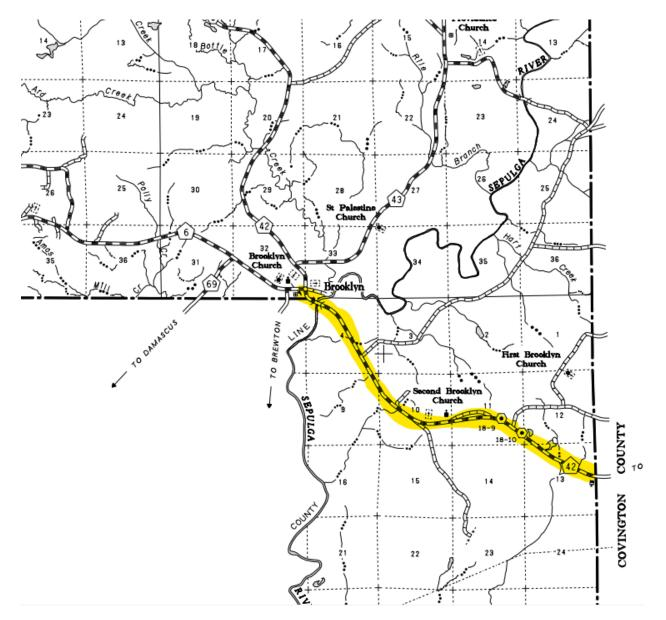



Date Approved by the Conecuh County Commission: August 29, 2023

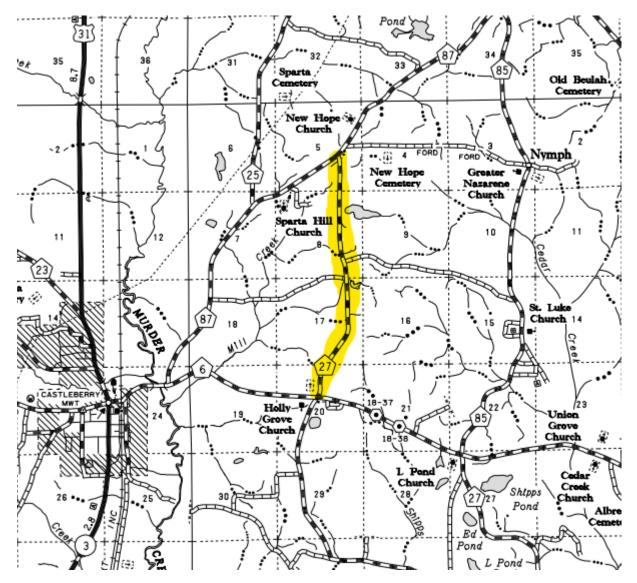
Г	Map ndex	Project No.	Road Name/Number	Begin		End		Pro			roject Details							
I				Lat.	Long.	Lat.	Long.	Road Improvement Project	Bridge Improvement Project	Project Length (miles)	Description of Work	Total Project Estimated Cost	Estimated Amount Planned To Be Utilized Under Competitive Bid	Estimated Amount Planned To Be Utilized Under Public Works	Amount Expended exempt from Competitive and/ or Public Works Contracts	County Rebuild Alabama Funds or Federal Aid Exchange Funds (List fund type separately for projects involving both CRAFs and FAEFs)	CRAF Amount	FAEF Amount
	Estimated Beginning Balance															\$0.00	\$0.00	
	Estimated Annual Revenue															\$540,000.00	\$400,000.00	
	Rebuild Funds Received from Municipalities through MOUs															\$0.00	\$0.00	
	1	RAA-CCP-18-01-2023	C.R. 42	31.262898	-86.768307	31.225182	-86.700469	Х		4.96	Resurfacing from C.R.6 - Covington County Line	\$545,600.00	\$545,600.00	\$0.00		CRAF	\$145,600.00	\$400,000.00
	2	RAA-CCP-18-02-2023	C.R. 27	31.340320	-86.976916	31.299709	-86.981396	Х		2.91	Resurfacing from C.R. 6 - Jayvilla	\$320,100.00	\$320,100.00	\$0.00		CRAF	\$320,100.00	\$0.00
	3	RAA-CCP-18-05-2023	C.R. 15	31.334965	-87.150956	31.348208	-87.129833	Х		1.50	Resurfacing from C.R. 6 - C.R. 95	\$172,500.00	\$172,500.00	\$0.00		CRAF/FAEF	\$172,500.00	\$0.00
ſ	4	RAA-CCP-18-06-2023	C.R. 87	31.0179	-86.0106	31.3654	-86.9453	Х		6.16	Resuracing C.R. 87	\$677,600.00	\$677,600.00	\$0.00		CRAF	\$677,600.00	\$0.00
	Totals/Page Totals			Total Miles Addressed by CTP Does Not Include Bridge Projects)				(Total	Mileage	15.53	Total CTP Estimated Costs	\$1,715,800.00	\$1,715,800.00	\$0.00	\$0.00	Total CRAF/FAEF Remaining Estimated	-\$775,800.00	\$0.00

Date Amended by the Conecuh County Commission: (If Applicable)

Note: Any amendments to the CTP shall follow the same guidelines and procedures as the original approval process.

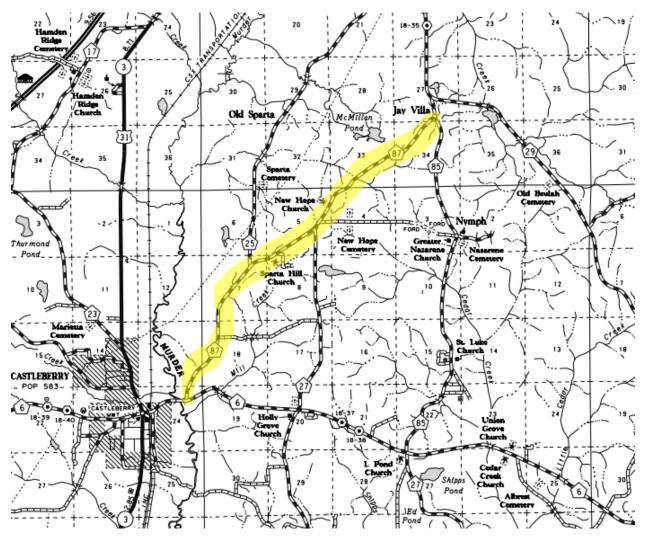






CR 27 Map Location

CR-87



CR-15

